

City of Klamath Falls

Review of Oregon Water Resources Department model for Fremont and Wocus wells, and the Conger well field Dr. Rob Annear, P.E., Cindy Bartlett, R.G., and Erin Dunbar



Preliminary and Confidential

engineers | scientists | innovators

Geosyntec.com



Purpose and Scope

Purpose

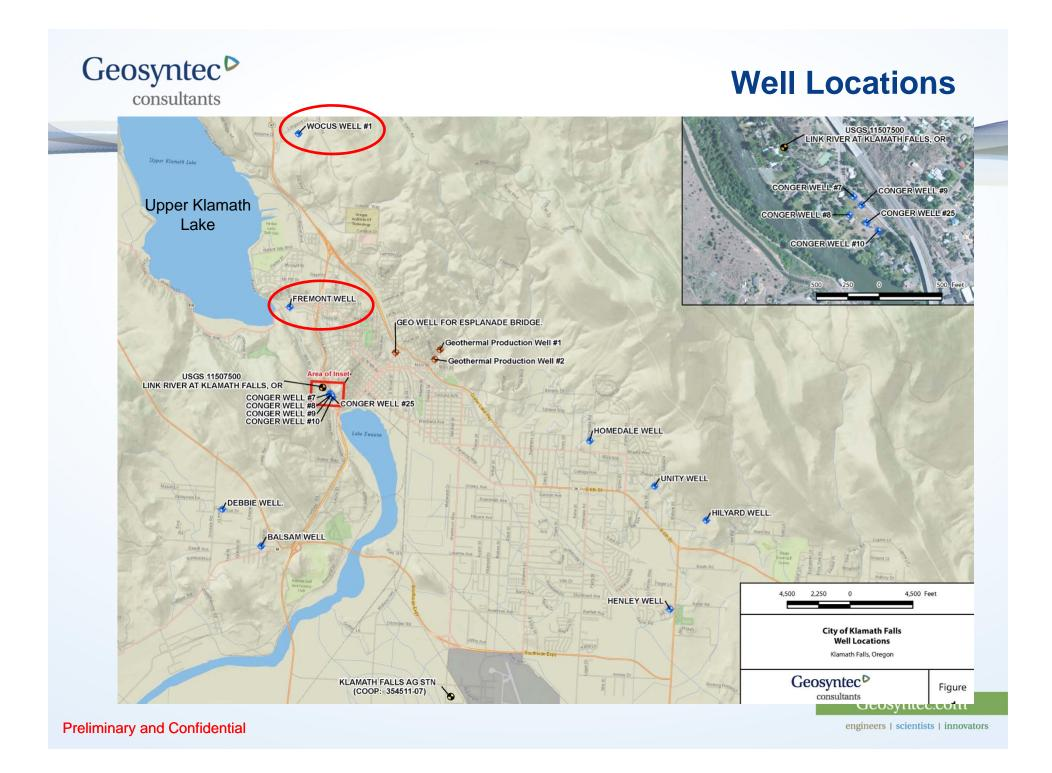
- 1. Understand technical basis for OWRD shutoff notice issued to City for two wells, Wocus and Fremont;
- 2. Conduct analyses/modeling to potentially challenge the OWRD model; and
- 3. Address City questions and concerns about the future stability of their groundwater supply and geothermal wells.

Scope

- 1. Review background information:
 - a. Review existing City well data for Wocus, Fremont, and Conger wells
 - b. USGS Reports and Model Findings
 - c. Reviewed geology and hydrogeology
- 2. Review OWRD Model (based on Hunt, 2003)
- 3. Evaluate Alternative Model
- 4. Evaluate Geothermal Sustainability
- 5. Provide advice and next steps

Geosyntec.com

Preliminary and Confidential





Background

- Geologic stratigraphy for Wocus, Fremont, and Conger wells:
 - A mix of volcanic (basalts) and sedimentary (clays, sands) formations
 - Very different hydrogeologic properties for water flow both horizontally and vertically
- Daily pumping activity for Wocus, Fremont, and Conger wells
 - In 2013 for example:
 - Wocus well was operated 2 days
 - Fremont well was operated from May October
 - Conger well field was operated at 100%, but each well intermittently.
 - Fremont and Conger pump more in summer.
 - Average pumping rates for Fremont and Conger have not increased over the last 15 years.

Geosyntec.com



Background

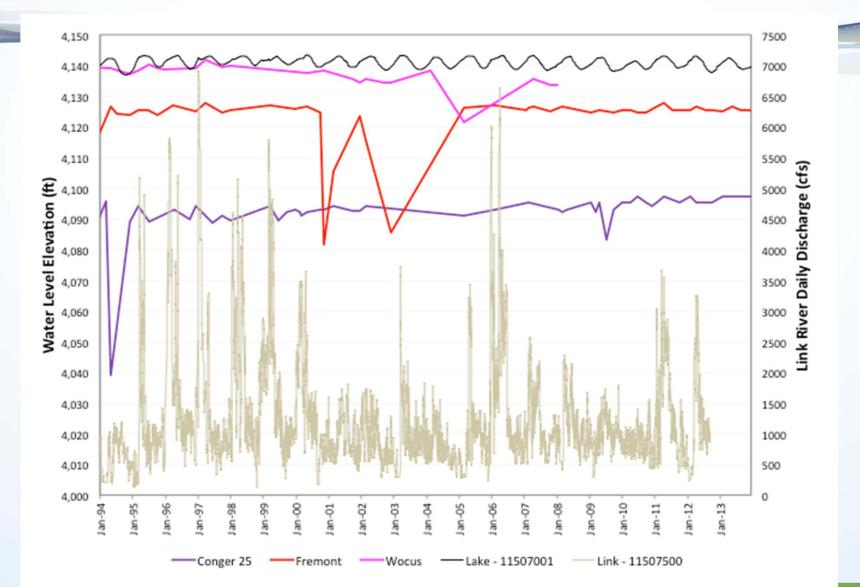
Local hydrology reviewed

- Link River discharge, regulated by dam and lake level management.
- Klamath Lake surface water elevations.
- Precipitation record at Klamath Airport, increased precipitation is reflected in increased flows in the Link River.
- Water levels of Wocus, Fremont, and Conger wells
 - Water levels general stable to slightly declining at a couple wells.
- Aquifer pump test data for Wocus well (1991 and 1992)
 - Water level data from observation wells don't show significant influence.
 - The shallow well observation data establish that pumping has:
 - little influence on shallow groundwater; and
 - little influence on surface water.





Local Hydrology



Preliminary and Confidential

engineers | scientists | innovators

c.com



Review of USGS Reports

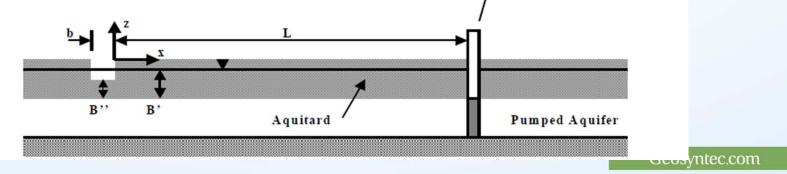
- Groundwater Hydrology of the Upper Klamath Basin (Gannett et al., 2007)
 - General descriptions of regional groundwater flow
 - Geologic units (9 total)
 - Aquifer properties estimated from selected wells
- Groundwater Simulation and Management Models for the Upper Klamath Basin (Gannett et al., 2012)
 - Basin-wide groundwater model (MODFLOW)
 - Assigned geologic unit thicknesses and aquifer properties





OWRD Shutoff Basis, OWRD Model Review

- A shutoff notice based on OWRD's model and "draft" OAR guidance was provided to the City in June 2014.
- OWRD provided a copy of their spreadsheet model in August 2014, which was developed in March 2014 based in part on the model by Hunt (Hunt, 2003).
- Used to calculate stream depletion and recovery based on a pumping scheme.
- The OWRD model was re-run using updated aquifer properties from the USGS models.

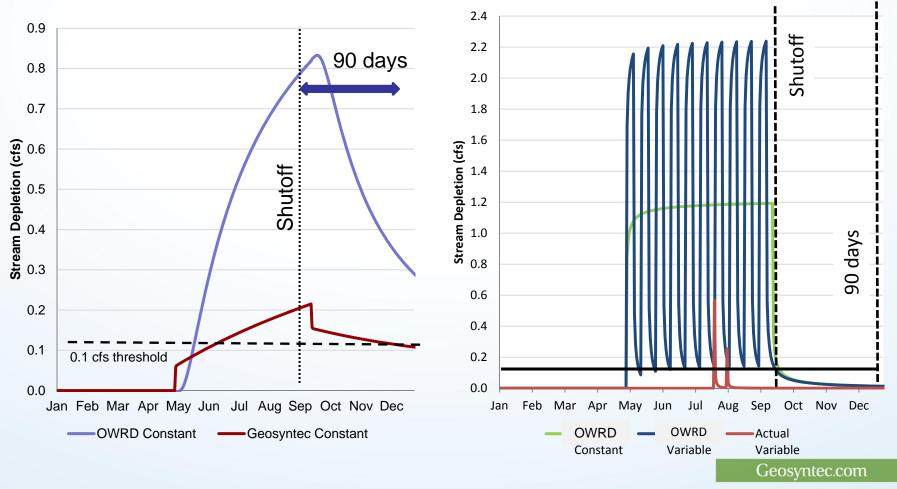




OWRD Model Stream Depletion Results Constant & Variable Pumping

Fremont Well

Wocus Well



Preliminary and Confidential



OWRD Model Review Results

- OWRD Model Review Findings:
 - Assumes the <u>only source of water</u> to the well is coming from the <u>nearby surface water</u>.
 - The vertical hydraulic conductivity is too high relative to the horizontal hydraulic conductivity.
 - Assumes the wells are pumped as <u>irrigation wells</u> (not as municipal supply).
 - Assumes ½ of the maximum pumping rate (per water rights), <u>instead of</u> <u>actual pumping rates.</u>
 - No accompanying report to explain the basis for decision making for shutoff.
 - States it uses aquifer properties from USGS basin-wide model, but values cannot be replicated.





OWRD Model Review Results

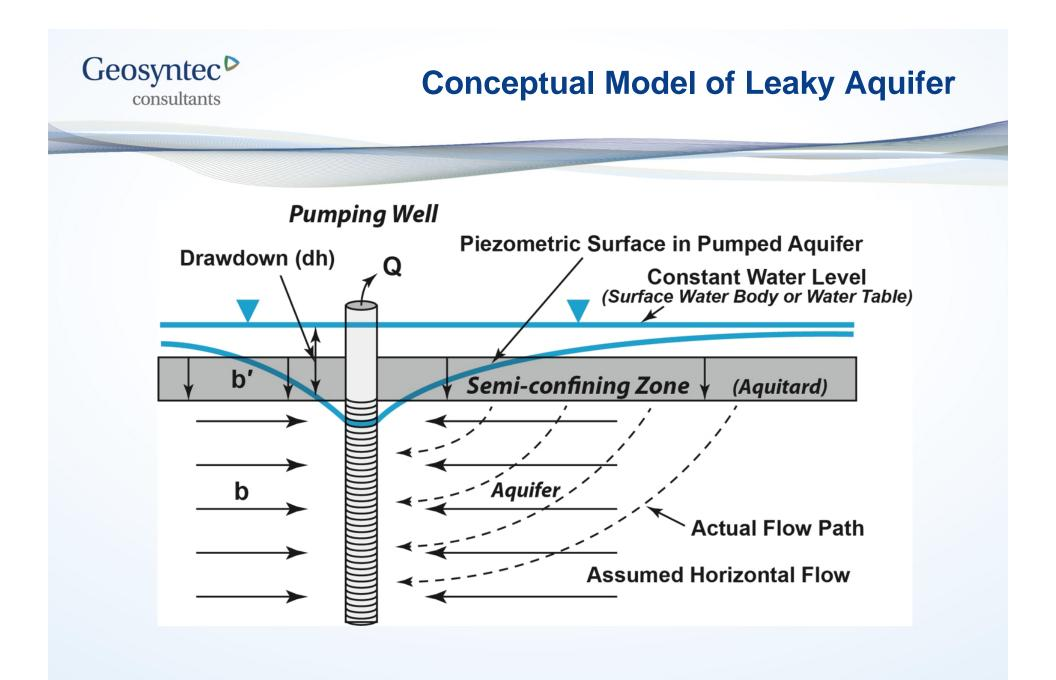
Modified the OWRD model

- Used USGS aquifer properties.
- Used actual City pumping rates.

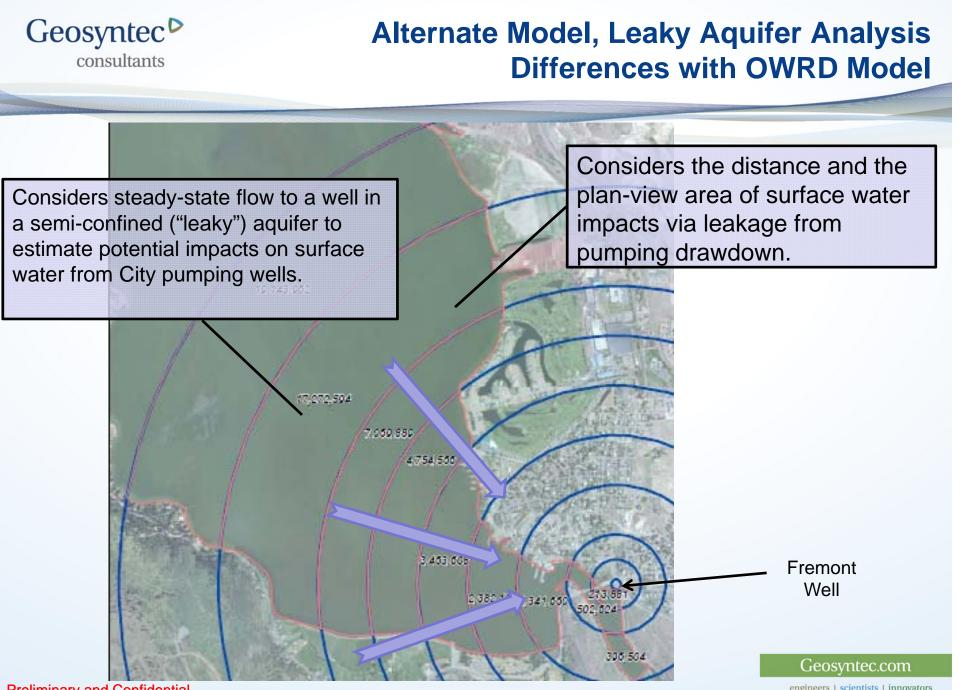
Results

- Almost no impact from Fremont and Wocus wells, and considerably less impact from the Conger well field to local stream depletion.
- Model assumptions for municipal supply are flawed.
- Use of alternate model was recommended.

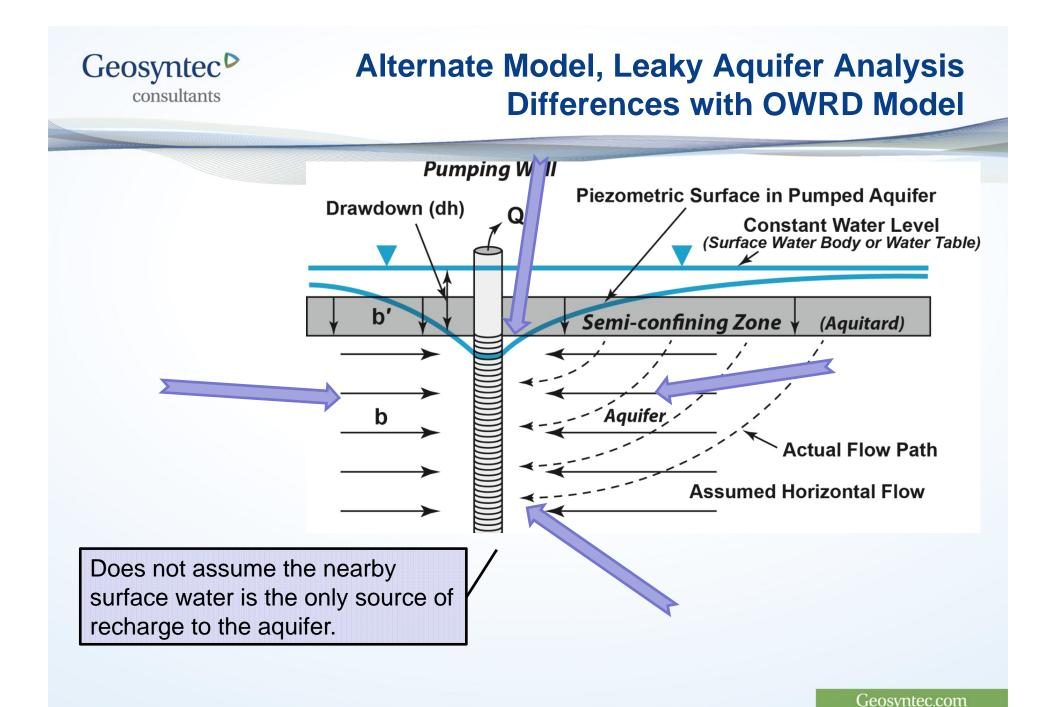




Geosyntec.com



Preliminary and Confidential





Alternate Model Leaky Aquifer Analysis

Leaky aquifer model simulations for the Wocus, Fremont, and Conger wells

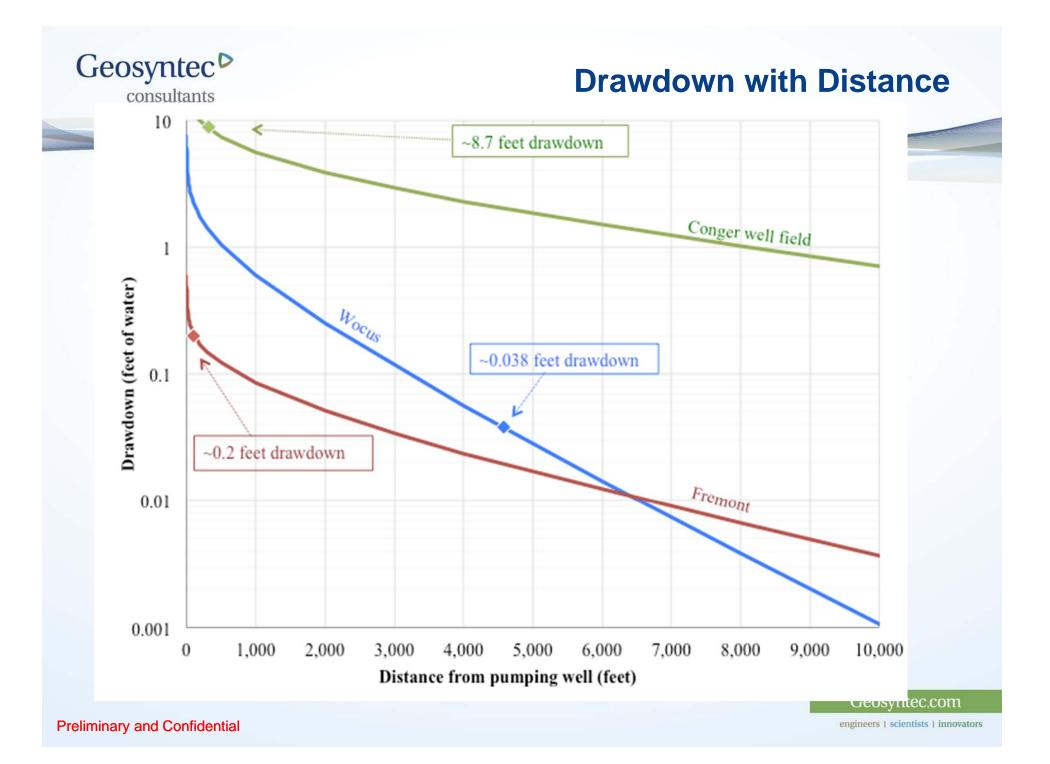
- Used aquifer characteristics from the USGS.
- Used City pumping data; Conger well field analyzed as a group.

Steps for Alternate (Leaky Aquifer) Model

- Determine the flux of water in the aquifer and across an aquitard (leakance).
- Determine the groundwater drawdown at a distance from the pumping well.
- Determine the flow depletion at a distance from the pumping well.



Preliminary and Confidential





Leaky Aquifer Model Results

Geosvntec.com

engineers | scientists | innovators

Wocus

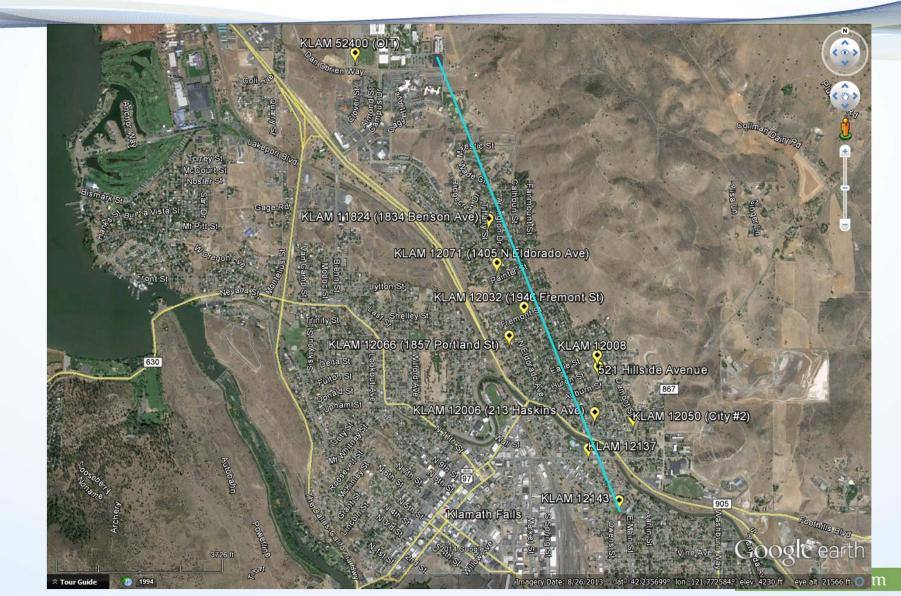
- Total flux: 0.0251 cfs (11.3 gpm)
- No recovery calculated because depletion is below OWRD criteria of 0.1 cfs.

Fremont

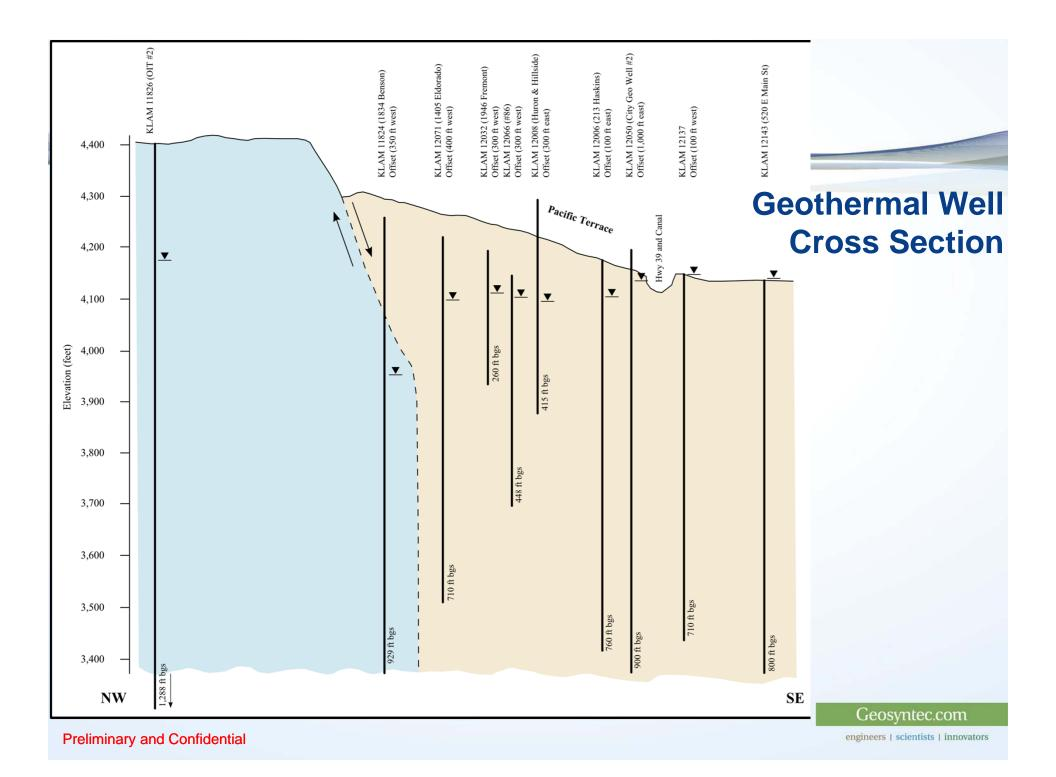
- Total flux: 0.00985 cfs (4.42 gpm)
- No recovery calculated because depletion is below OWRD criteria of 0.1 cfs.
- Conger well field
 - Total flux: 1.0431 cfs (468.1 gpm)
 - Calculated recovery results in complete recovery within a few days of shutoff.

Geothermal Wells Review and Analysis



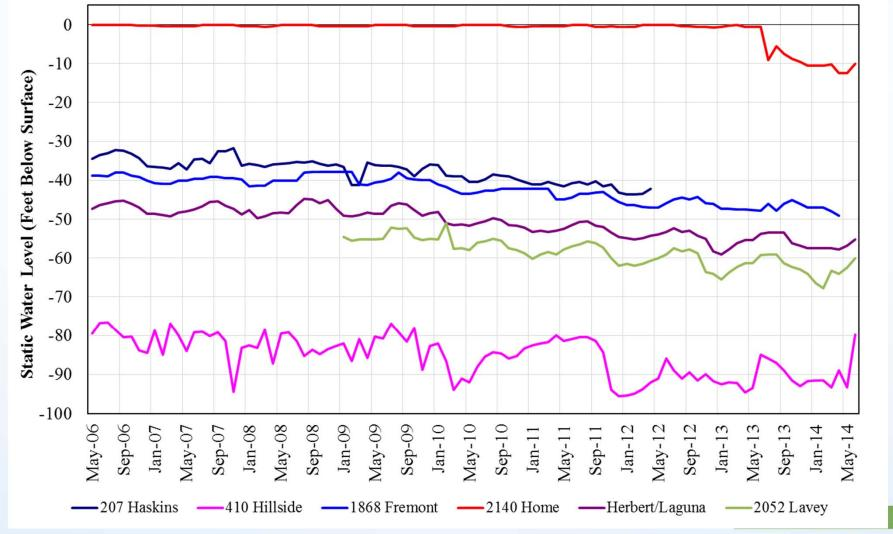


Preliminary and Confidential



Water Levels from the Surrounding Wells

Water Levels of other Geothermal Wells near City of Klamath Falls Geothermal Wells



Preliminary and Confidential

Geosyntec[▶]

consultants



- Water levels in two City and some residential wells indicate slight declines in water levels over the last eight years.
- Overall there do not appear to be significant declines in water levels or temperatures over the time period reviewed.
- Additional and more expanded monitoring is recommended to "fill in" the network.
- Measuring reference point elevations for the well network are needed.







- The OWRD model is flawed for municipal use for several reasons.
- The modified OWRD model reveals considerably less impacts, but is still problematic.
- The alternative model is more appropriate.
- Results of the alternative model shows no impacts.







- Possible meeting with OWRD to present results and discuss shutoff notice.
- Continue to monitor water levels from the City's and other private and geothermal wells.
- Expand geothermal monitoring network and survey measuring points.
- MODFLOW could be a useful tool going forward with more functional properties in the model for long-range planning.



Preliminary and Confidential